

Western Area Planning Committee

18 January 2023

7a) PL/2021/10237 - The Old Vicarage & Staverton House, 51A New Terrace, Staverton, BA14 6NX

Demolition of existing care home with replacement building providing 9 bedrooms on lower ground floor, 9 bedrooms on ground floor and 14 bedrooms on first floor, all with auxiliary space, & together with the existing home would provide 52 bedrooms in total.

Recommendation: Approve with conditions







Aerial Photography

Existing Site Plan



Staverton House Elevations – to be retained



Proposed Site Plan – with red dashed outline showing building to be demolished



Proposed 'revised' Elevation 'B' (front northern elevation of new building)



Proposed 'revised' Elevation 'A' (eastern side elevation) – with the blue dashed roof line being the original submission height)



7

Proposed 'revised' Elevation 'C' (western side elevation)



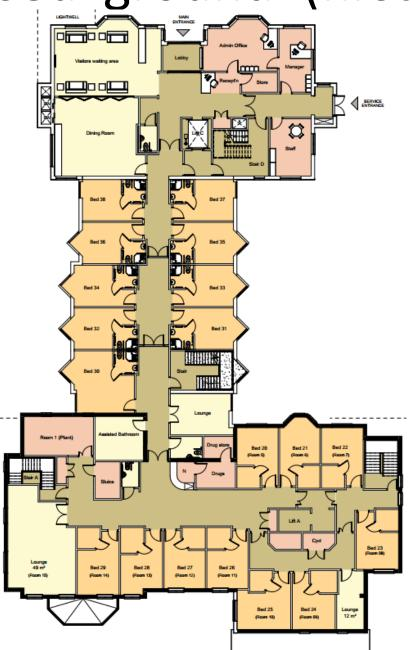
Elevation 'D'(rear southern elevation)



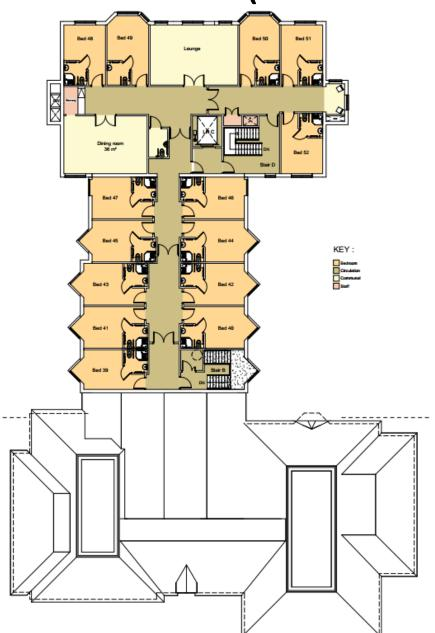
Proposed (lower ground floor)



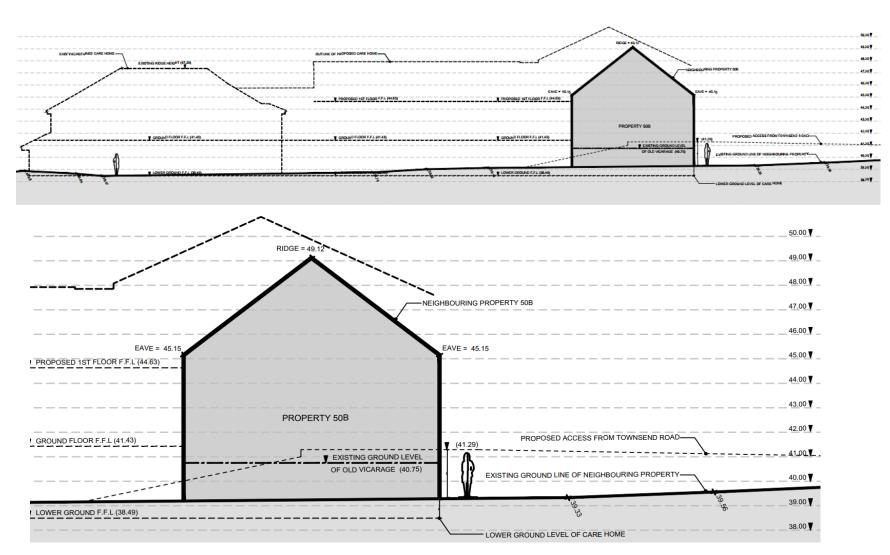
Proposed 'ground' (first floor)



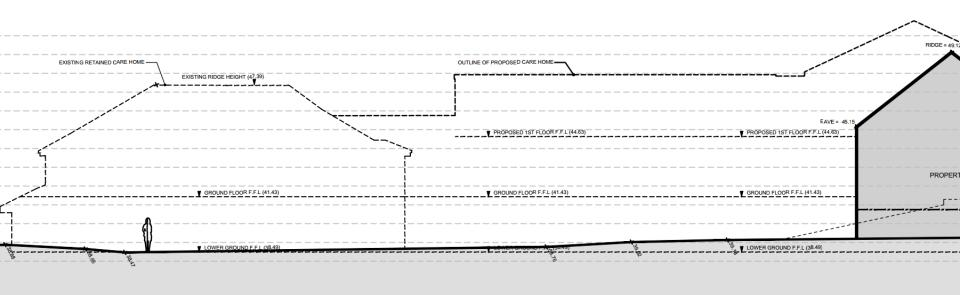
Proposed 'first' (second floor)



Proposed Site Levels Plan (eastern)



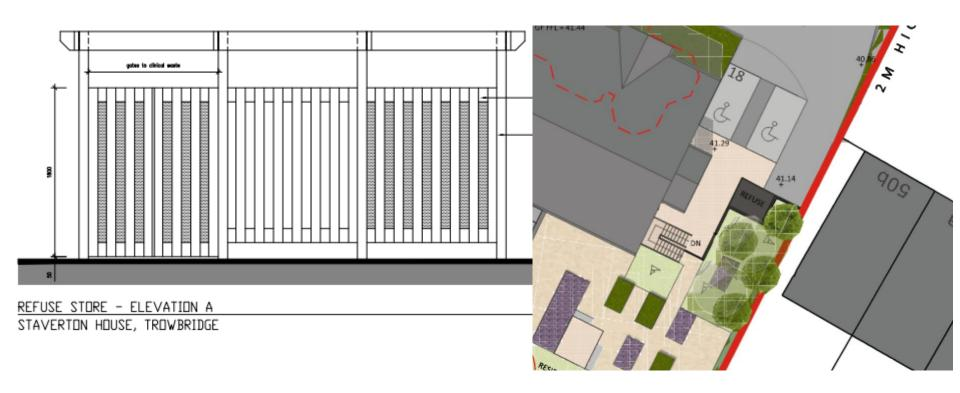
Proposed Site Levels (eastern)



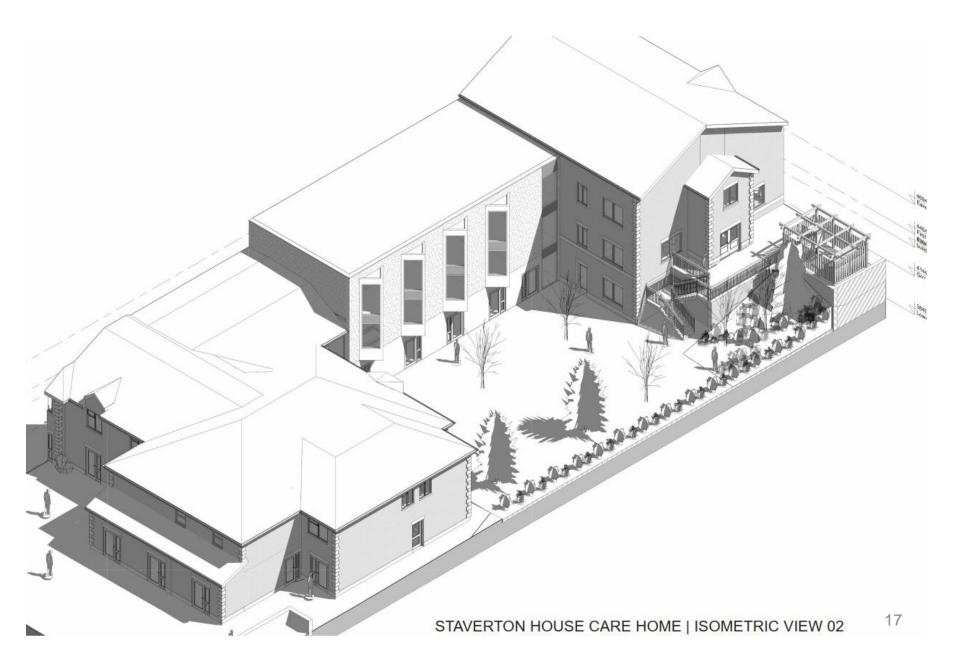
Boundary Treatment Section C



Proposed Bin Store and location



Boundary Treatment Isometric view 2



Boundary Treatment Isometric view 1 - looking north



Boundary Treatment Section A



Boundary Treatment Section B

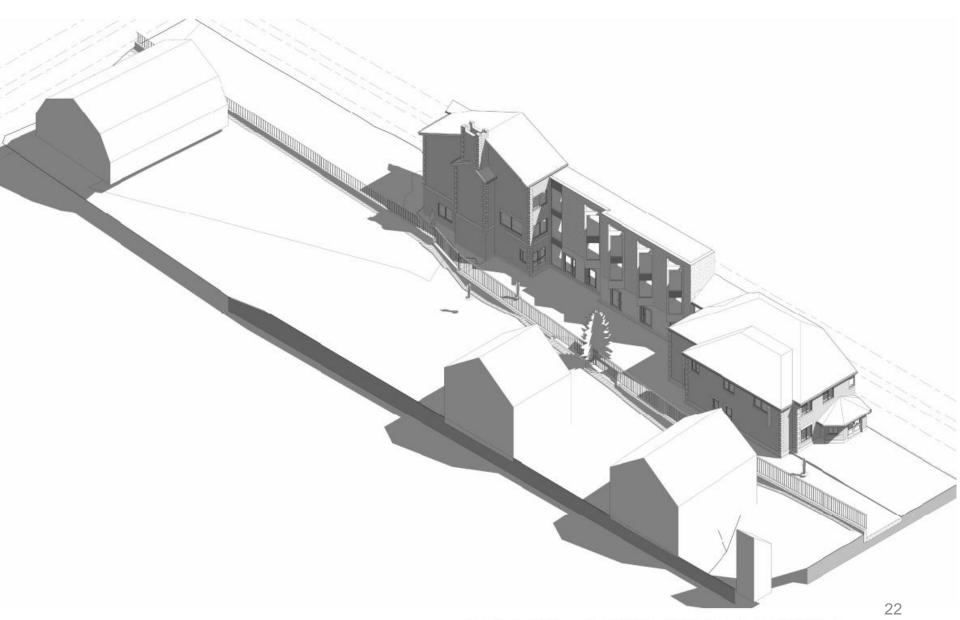


Long Western Elevation Section





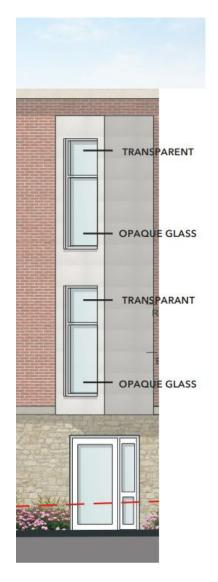
Isometric view 1 (western boundary)

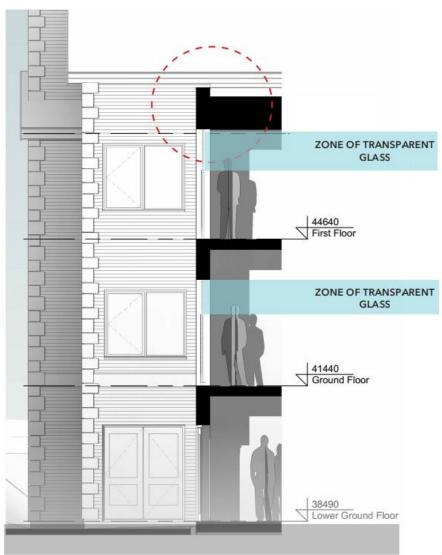


Proposed 'Sight Lines' from new windows

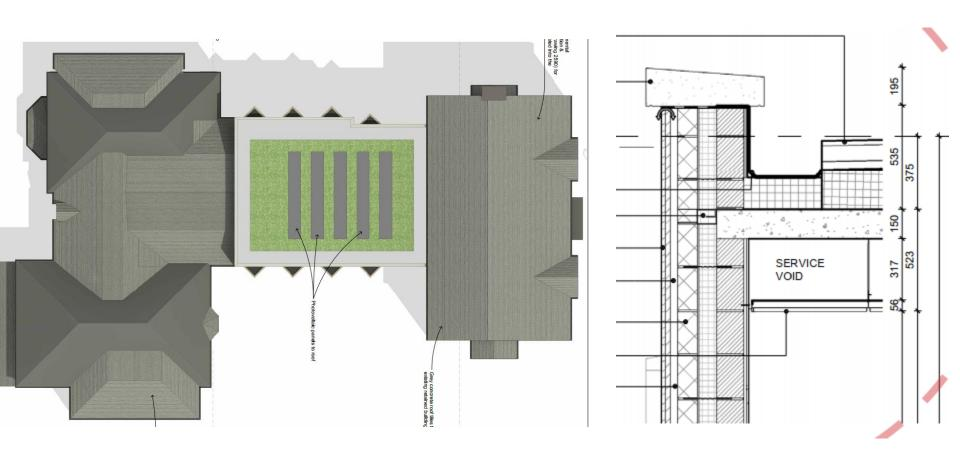


Western Elevation window details and cross section with obscure glazing for lower glazing panes

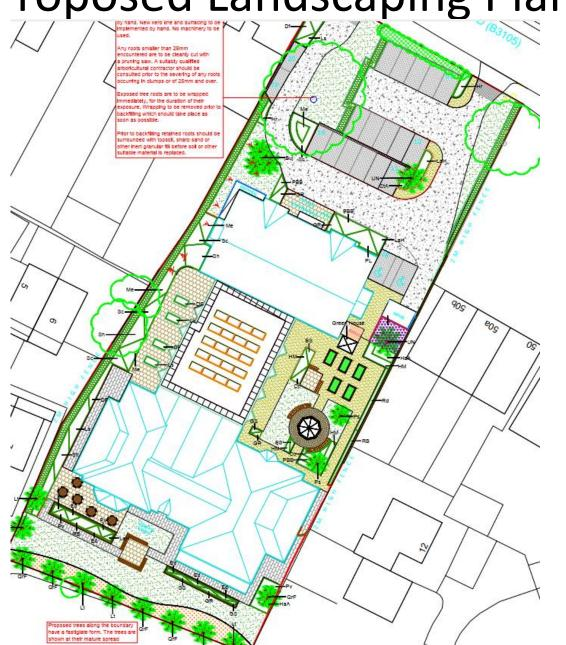




Roof Plan and Parapet Detail



Proposed Landscaping Plan



March 2019 Google Street View image of Front Elevation of the Old Vicarage



The Old Vicarage and No 52




The Old Vicarage



View From front car park to No 50b



View from Old Vicarage to Staverton House and No's 10, 11 and 12 Smallbrook Gardens



View from Old Vicarage to No 50b



Rear Elevation of Old Vicarage and view of No 50b from Staverton House



View from Lower Car Park to No's 10, 11 and 12
Smallbrook Gardens




View from No 50b garden (and snip of proposed site and elevation plan)








View from No 50b first floor balcony




View from proposed central section to Staverton House (left) and No 6 Littlebrook (right)



View from proposed central section to No 6 Littlebrook



View from proposed central section to No 52



View from proposed central section to No 52's rear garden and shed



View from Old Vicarage to No 52 (outbuildings to also be demolished)



Proposed Site Plan – with red dashed outline showing building to be demolished





Western Area Planning Committee

18 January 2023